


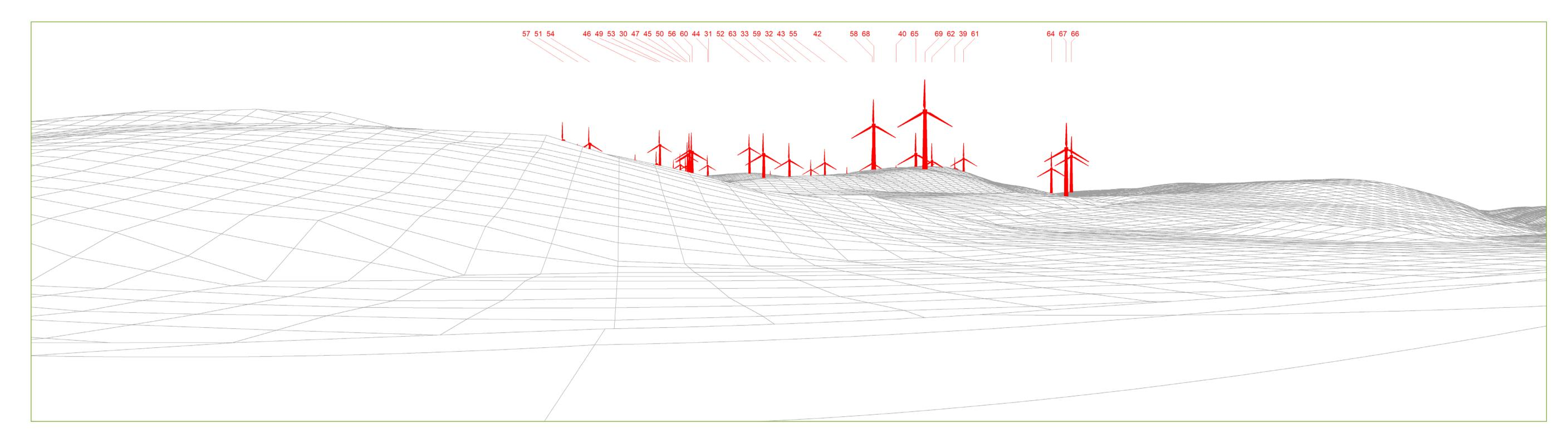
## **Teviot Wind Farm**

# Viewpoint 3

### A7 Southbound, South of Hawick



#### Baseline photograph



#### Wireline



#### Photomontage

Viewpoint 3: A7 Southbound, South of Hawick

#### **OS reference:**

344124 E 608387 N

AOD:

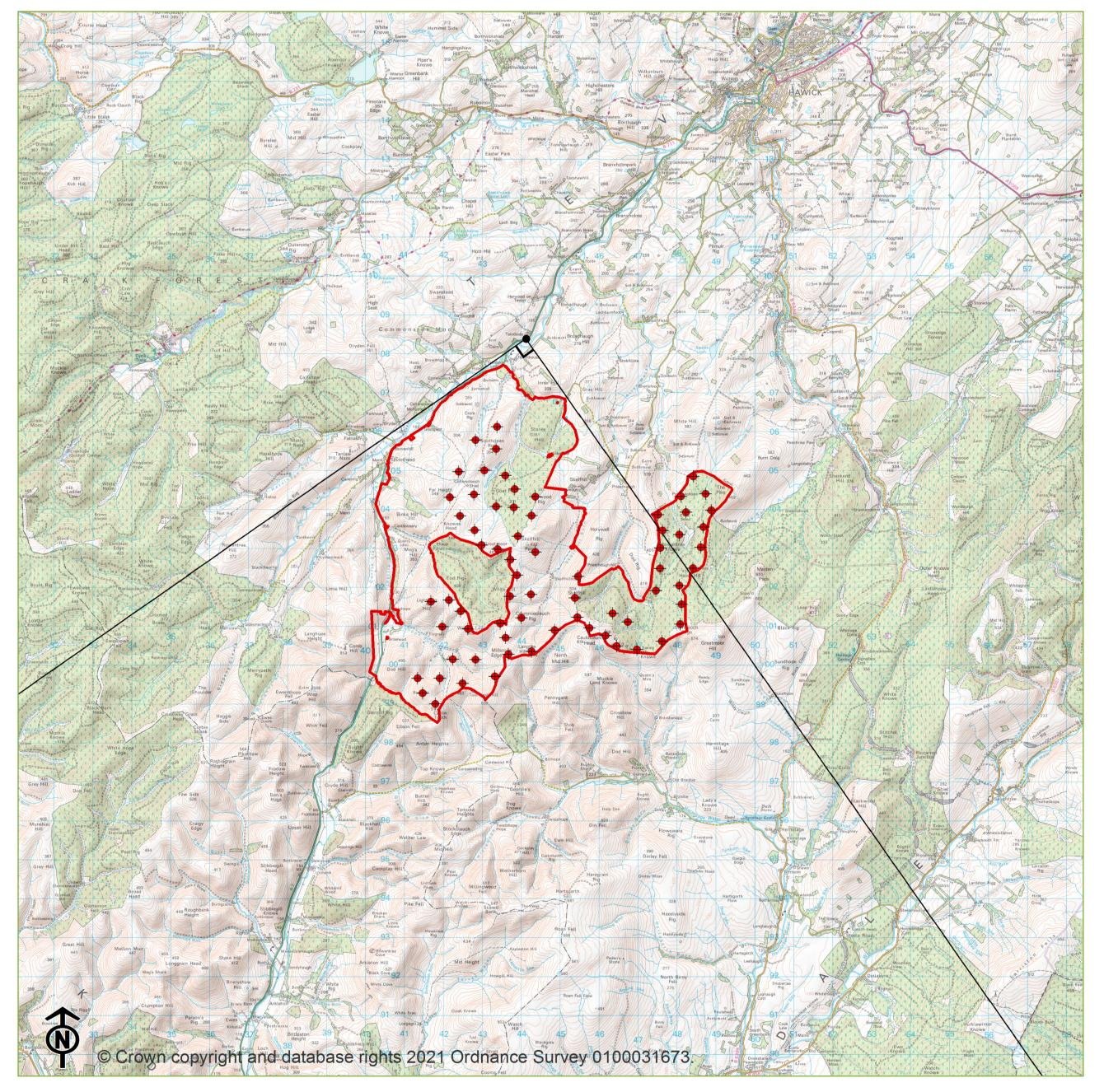
162 m

Direction of view:


**190°** 

Horizontal field of view:

90° (cylindrical projection)



**Viewpoint Location** 



## www.muirhallenergy.co.uk